DANIA ENTERTAINMENT CENTER

CAPITAL IMPROVEMENT PLAN

PHASES: 1.1, 1.2, 1.3, 2.1, 2.2, 2.3, 2.4

3.1, 3.2, 4.0, 4.1, 4.2, 4.3

SUBMITTAL DATE: AUGUST 12, 2014

SUBMITTED TO: CITY OF DANIA BEACH, FL

SUBMITTED BY: DANIA ENTERTAINMENT CENTER, LLC.



66213 SQFT LOS SOFT 185,980 60,77 23,035 \$0,77

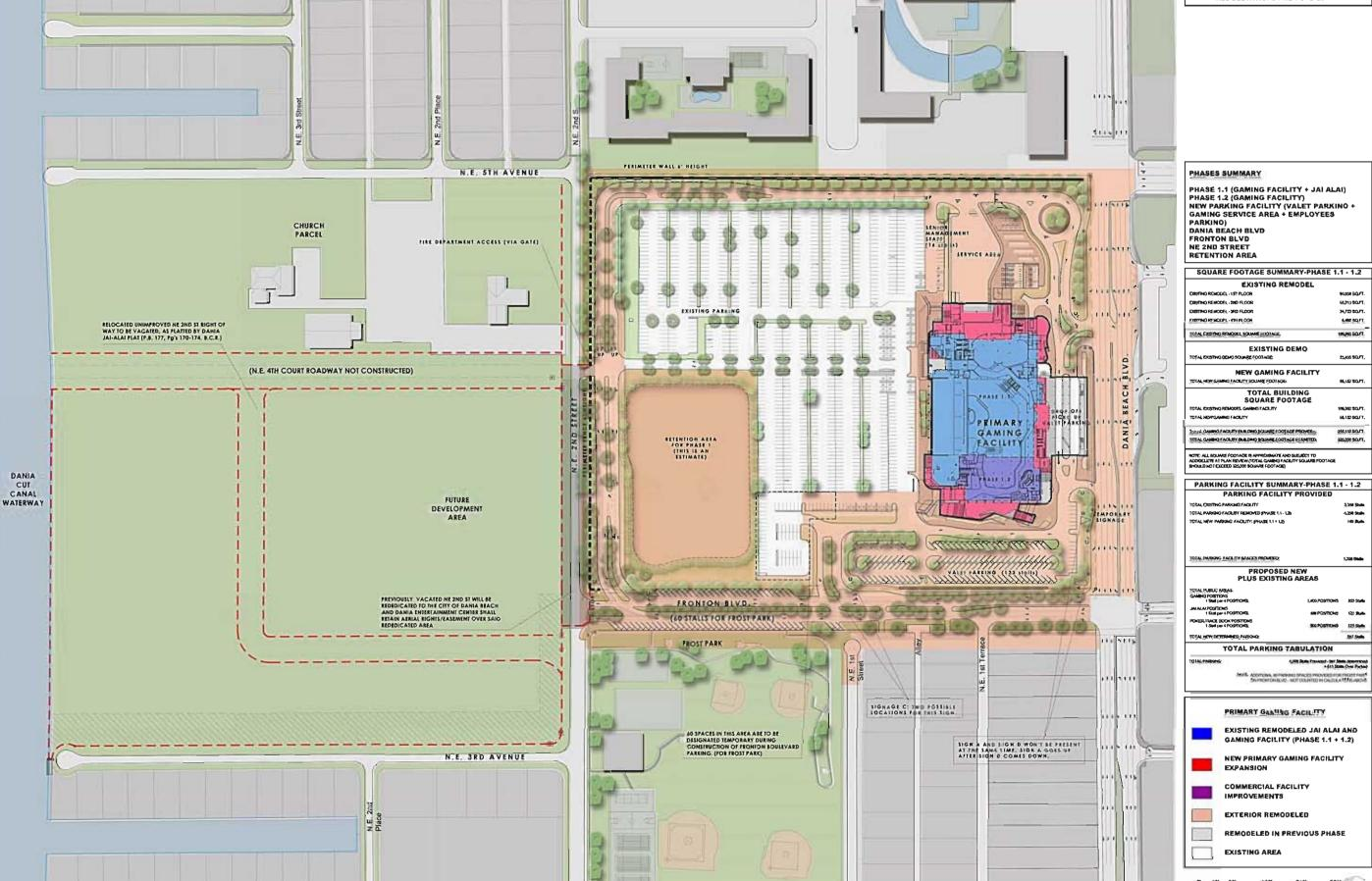
RELIEF SOUT.

186,960 SQLFT.

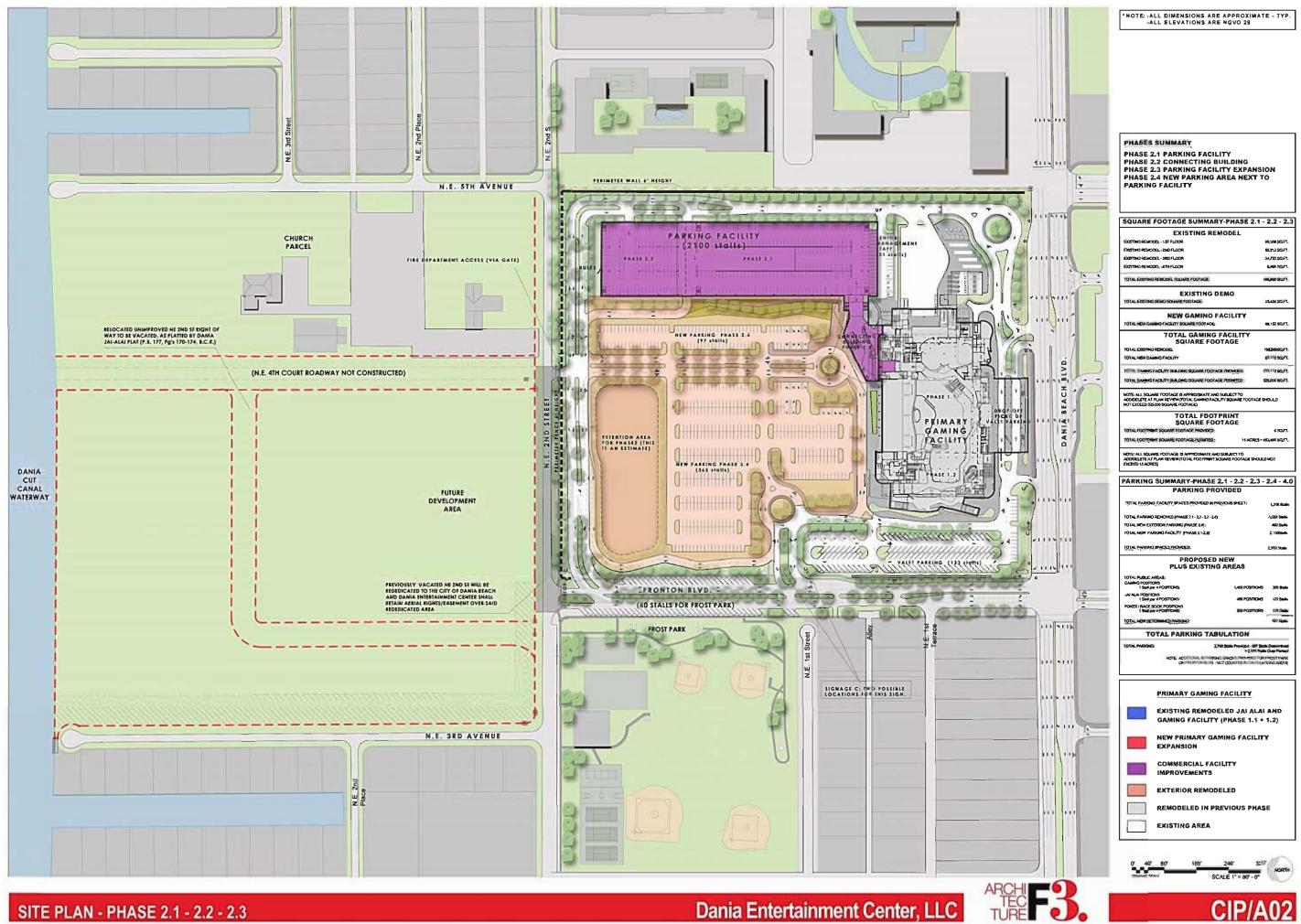
250,112 SQ.FT.

4.250 Stalls 142 Stalls

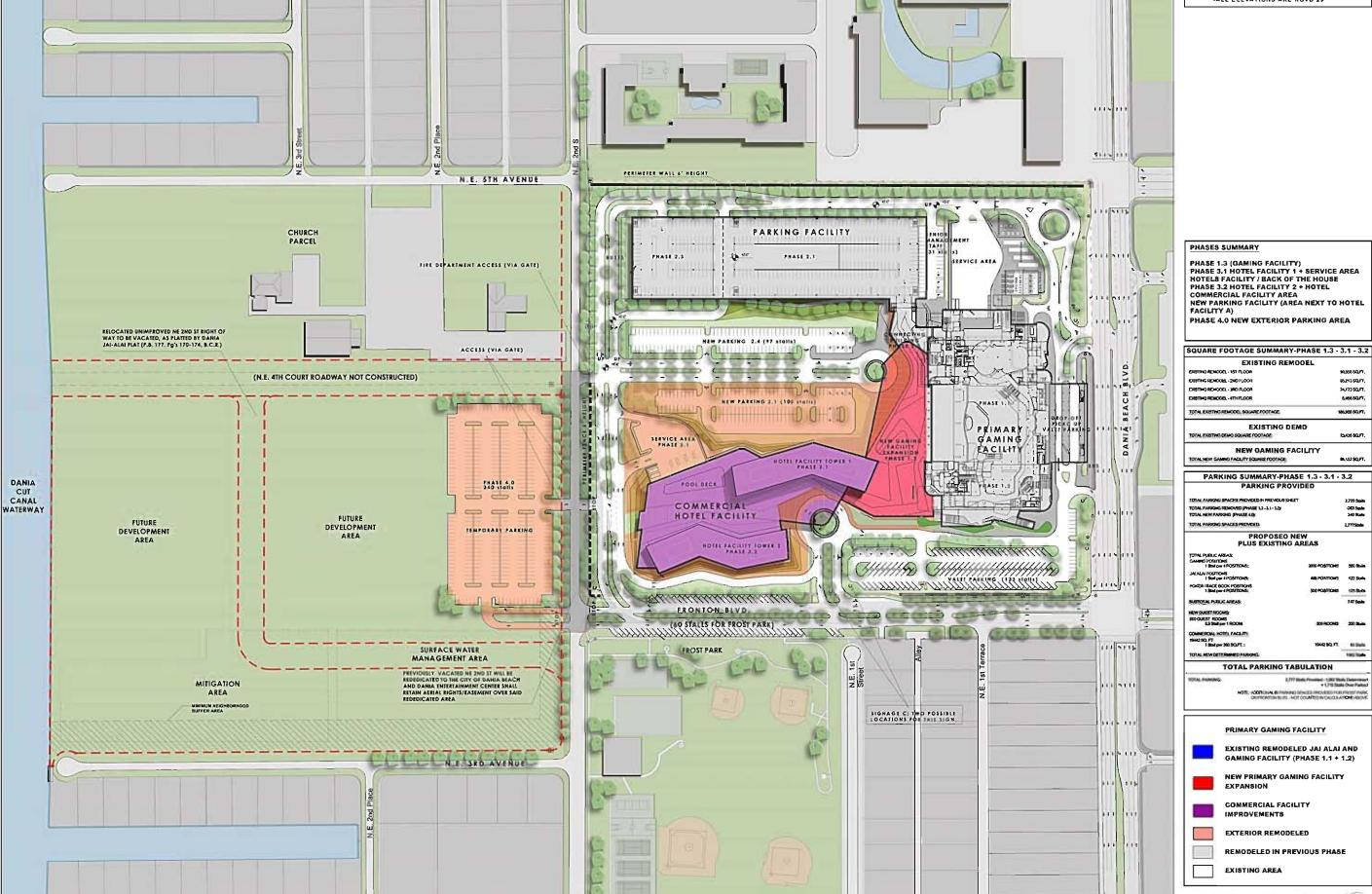
507 Stale



SCALE 1" = 60' - 0"



NOTE: -ALL DIMENSIONS ARE APPROXIMATE - TYP.
-ALL ELEVATIONS ARE NOVD 29



B21359JY.

24,72) SQJT,

160,900 SQ/T

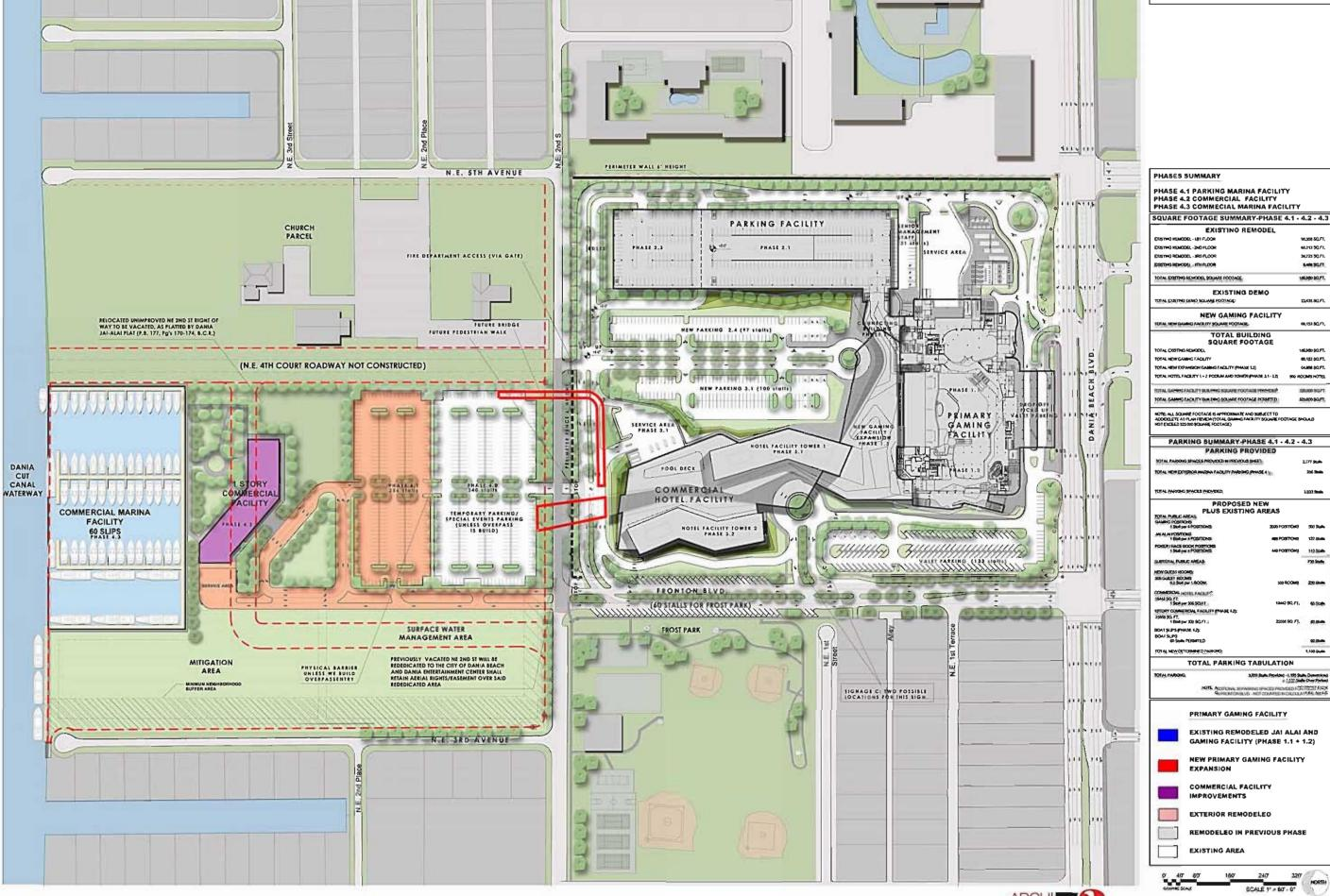
1,1775

EXISTING DEMO

NEW OAMING FACILITY

PROPOSEO NEW PLUS EXISTING AREAS

'NOTE; -ALL DIMENSIONS ARE APPROXIMATE - TYP.
-ALL ELEVATIONS ARE NGVD 29







VIEW TOWARDS NORTHEAST VIEW TOWARDS NORTHWEST





VIEW TOWARDS SOUTHEAST VIEW TOWARDS SOUTHWEST

ARCHITECTS.

"NOTE: FOR CLARITY LANDSCAPE NOT SHOWN, REFER TO LANDSCAPE PLANS FOR SPECIES LOCATIONS & SIZES.





VIEW TOWARDS NORTHEAST

VIEW TOWARDS NORTHWEST



VIEW TOWARDS SOUTHEAST

VIEW TOWARDS SOUTHWEST







VIEW TOWARDS NORTHEAST

VIEW TOWARDS NORTHWEST





VIEW TOWARDS SOUTHEAST

VIEW TOWARDS SOUTHWEST

ARCHI TEC TURE

"NOTE: FOR CLARITY LANDSCAPE NOT SHOWN, REFER TO LANDSCAPE PLANS FOR SPECIES LOCATIONS & SIZES.



VIEW TOWARDS NORTHEAST



VIEW TOWARDS NORTHWEST

F3

"NOTE: FOR CLARITY LANDSCAPE NOT SHOWN, REFER TO LANDSCAPE PLANS FOR SPECIES LOCATIONS & SIZES.



WEST ELEVATION



SOUTH ELEVATION



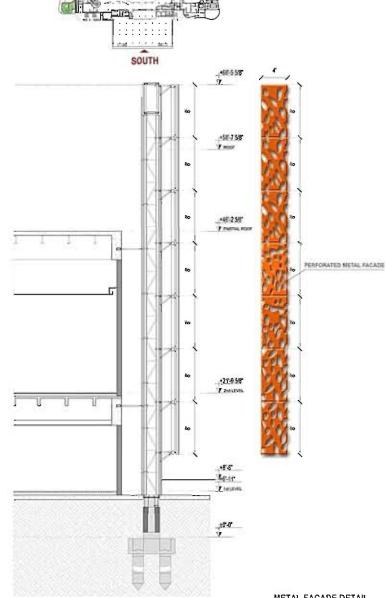
EAST ELEVATION

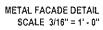


NORTH ELEVATION

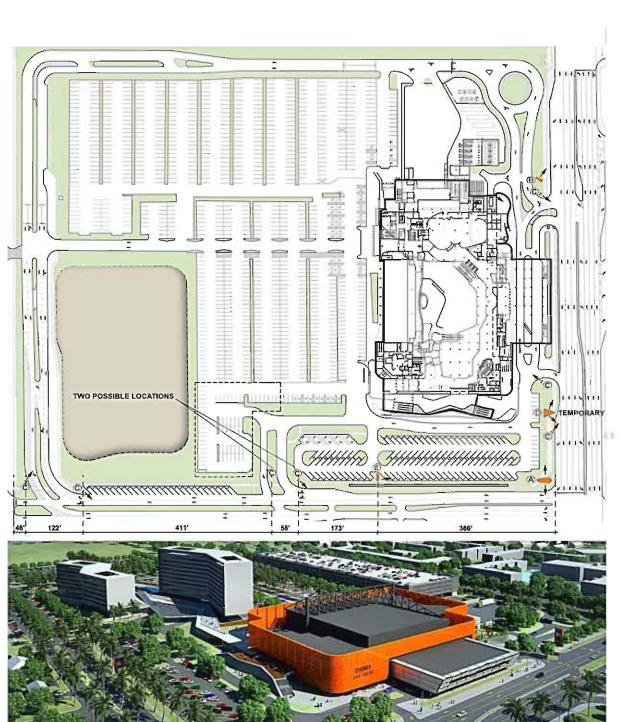
NOTE: -ALL ELEVATIONS ARE NGVD 29



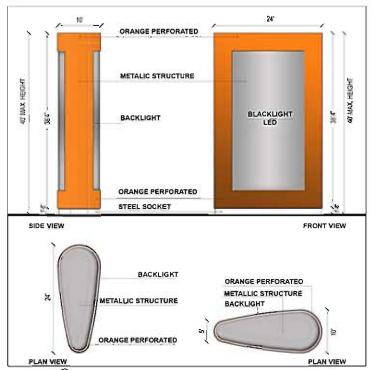


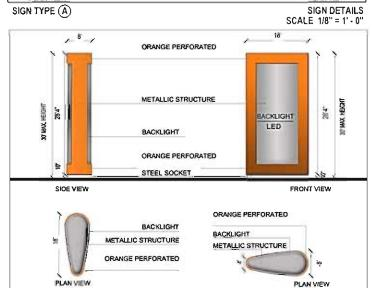


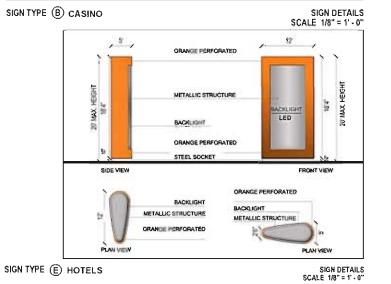








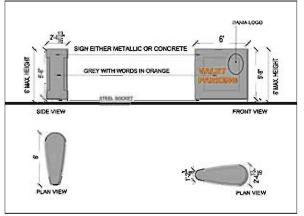




SOUTH ELEVATION



SIGN DETAIL



SIGN TYPE (C) PRELIMINARY DESIGN TO BE DETERMINED

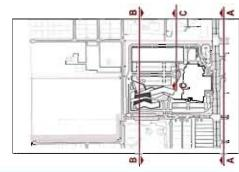
SIGN DETAILS SCALE 1/4" = 1' - 0"




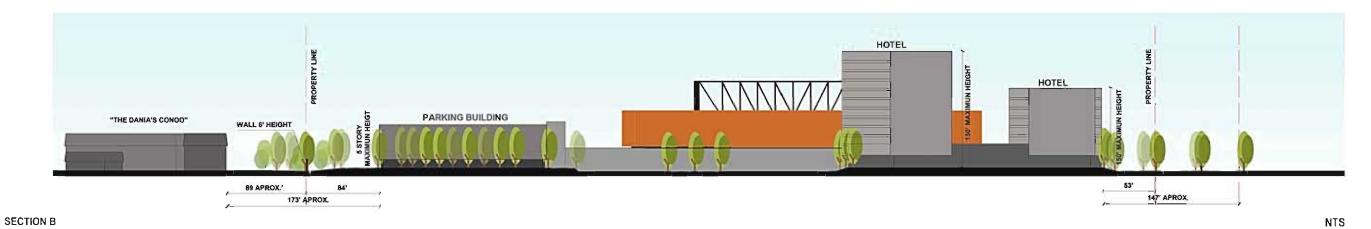


SIGN DETAILS N.I.S









PARKING BUILDING

WALL 6' HEIGHT

132' APROX.

SECTION C

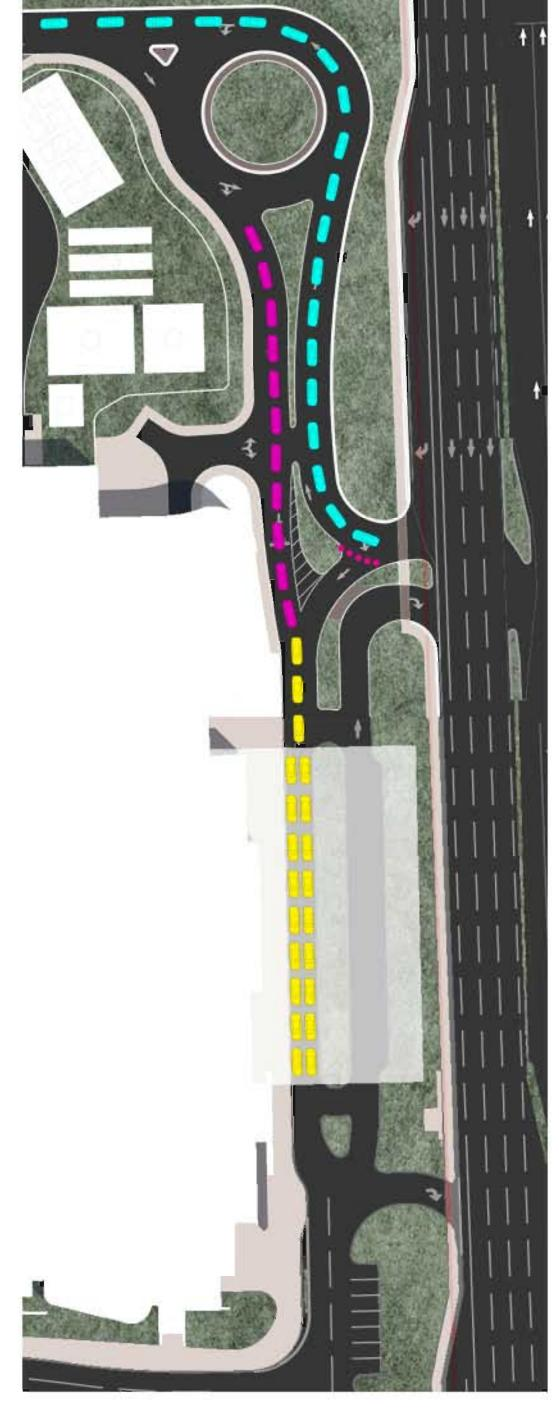
SCALE: 1/16"=1'-0"

'NOTE: FOR CLARITY LANDSCAPE NOT SHOWN, REFER TO LANDSCAPE PLANS FOR SPECIES LOCATIONS & SIZES.

NOTE: -ALL ELEVATIONS ARE NGVD 29



216' APROX.





REGULAR QUEUE HIGH-DEMAND QUEUE THROUGH ACCESS

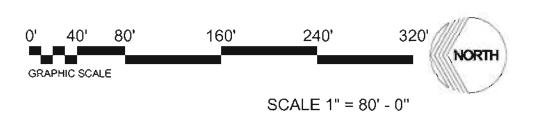
CONCEPTUAL **CIRCULATION PLAN**

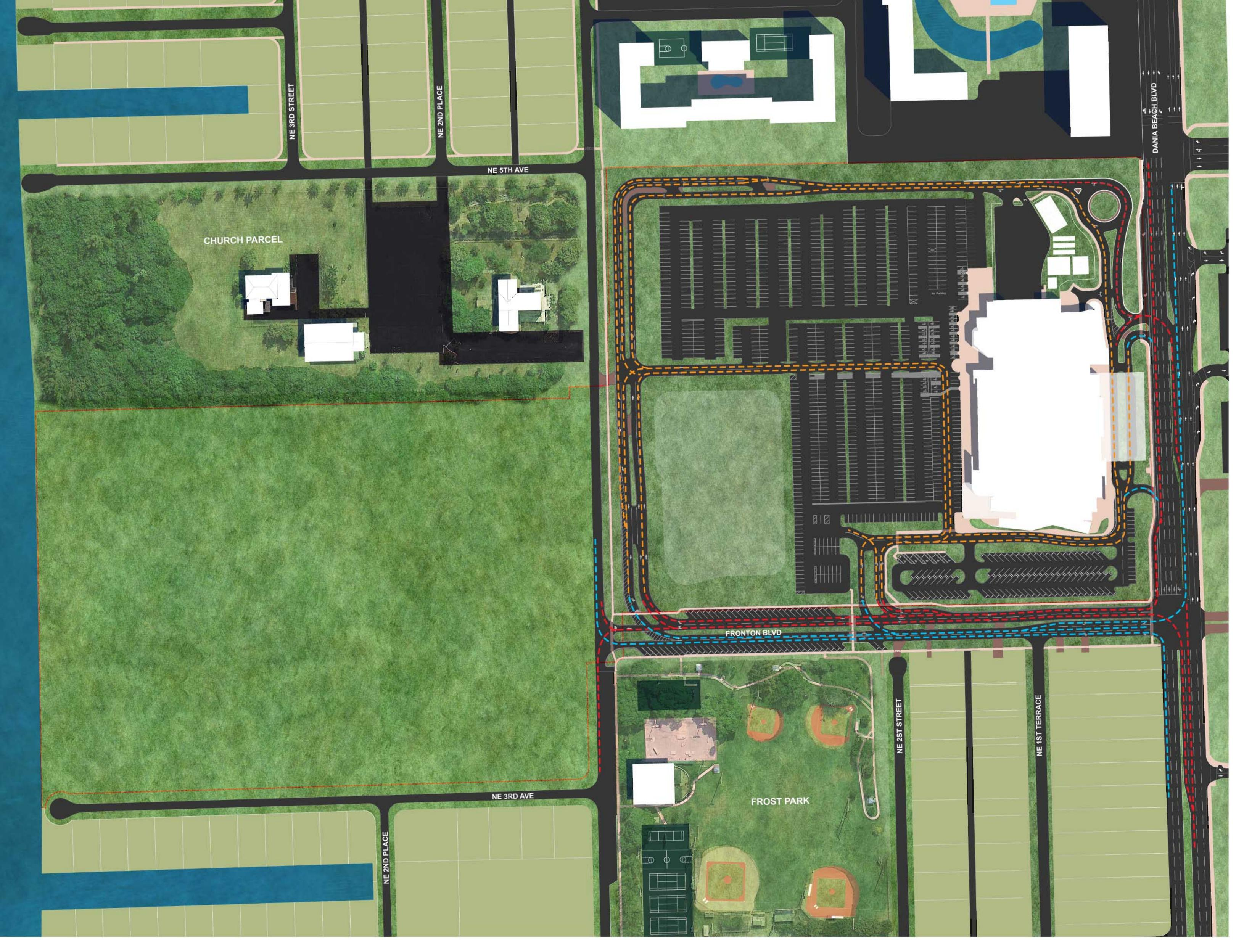
SYMBOLS LEGEND

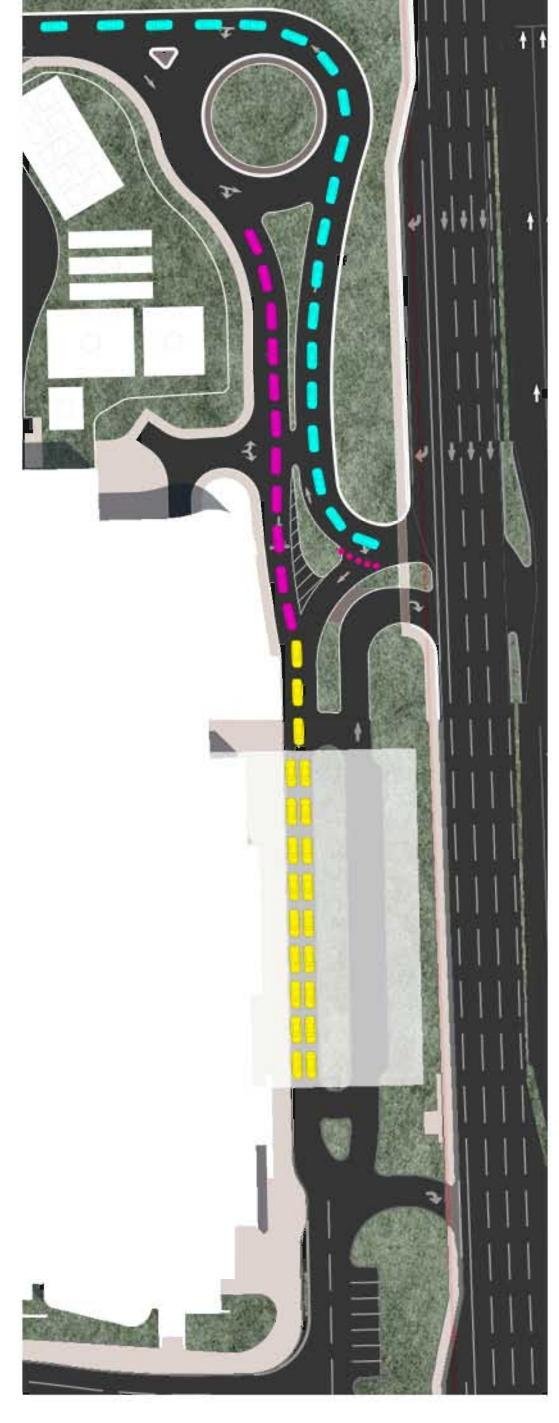
ACCESS ROUTES

EGRESS ROUTES

INTERNAL ROUTES







QUEUING STRATEGY DIAGRAM

REGULAR QUEUE HIGH-DEMAND QUEUE THROUGH ACCESS

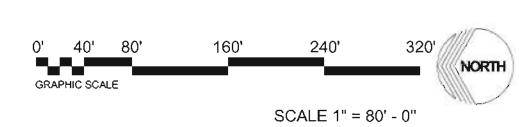
CONCEPTUAL **CIRCULATION PLAN**

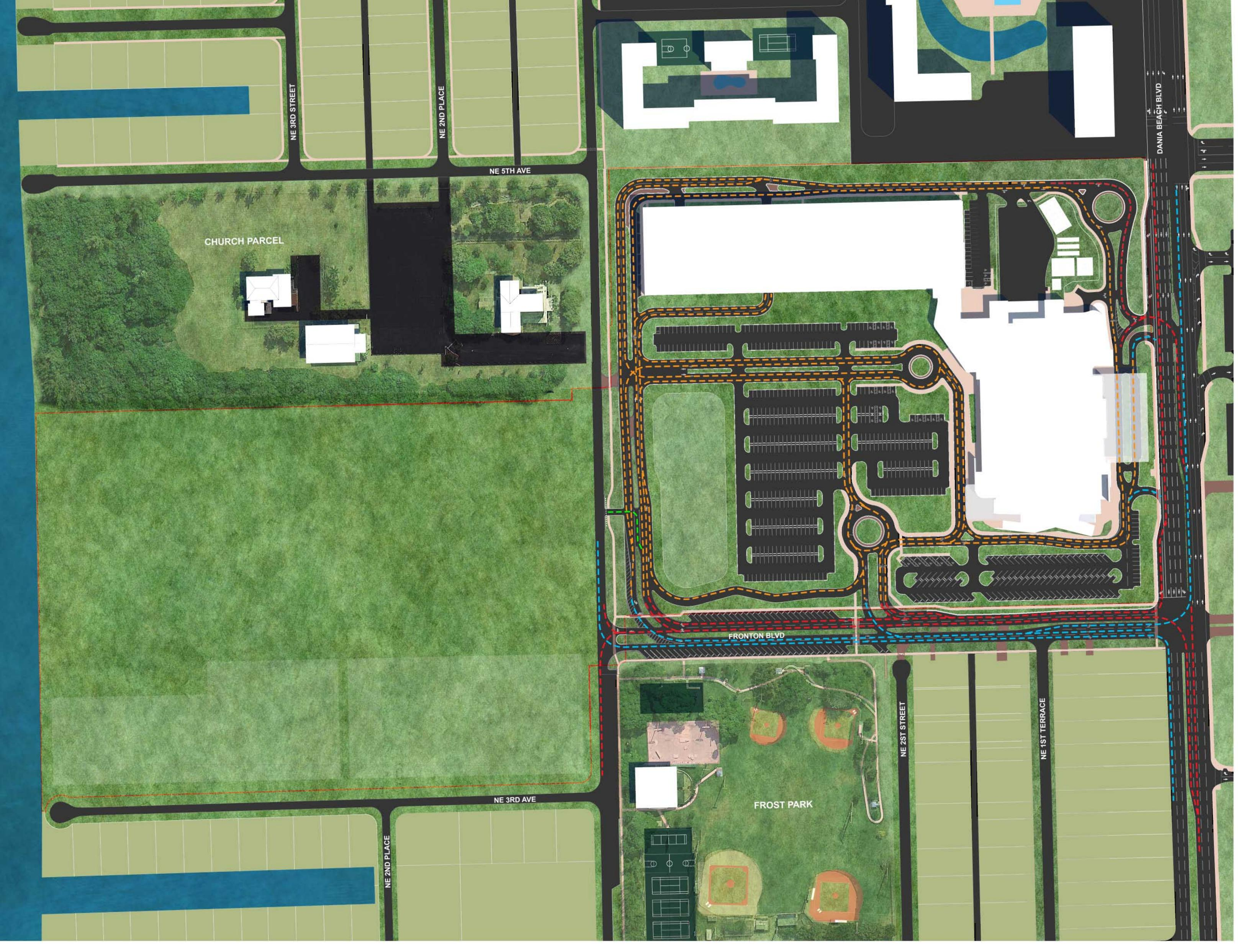
SYMBOLS LEGEND

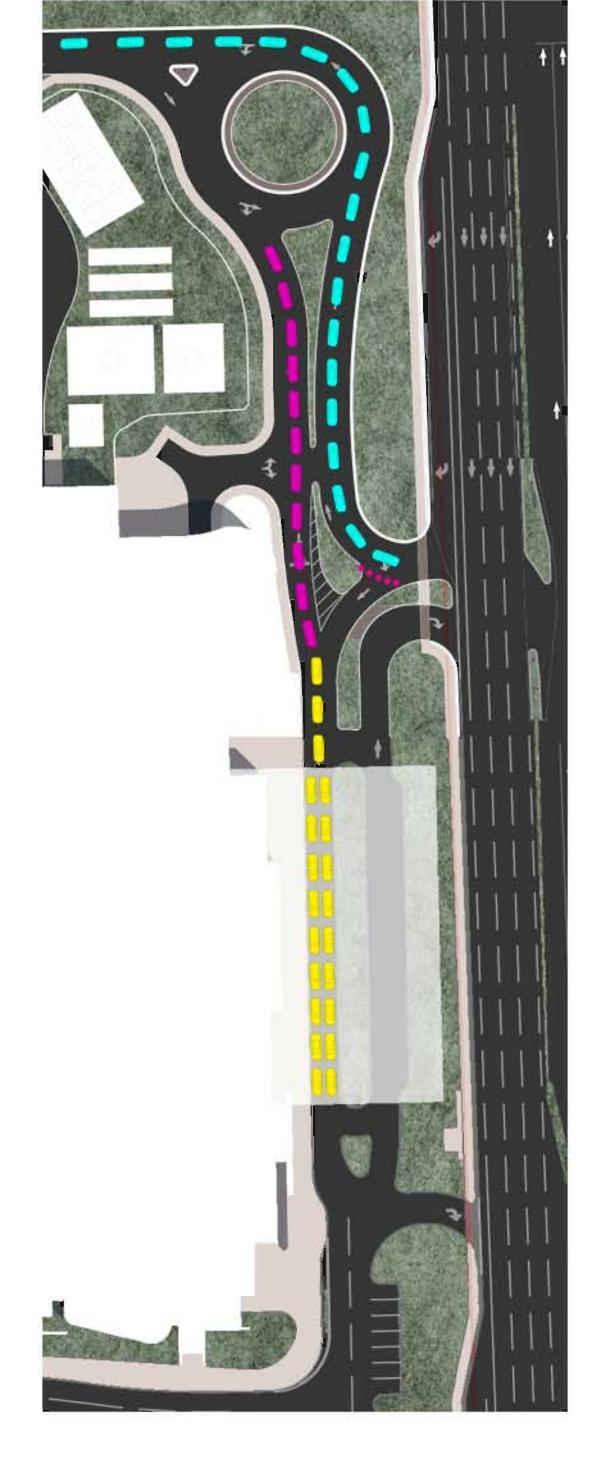
ACCESS ROUTES

EGRESS ROUTES

INTERNAL ROUTES







QUEUING STRATEGY DIAGRAM

REGULAR QUEUE HIGH-DEMAND QUEUE THROUGH ACCESS

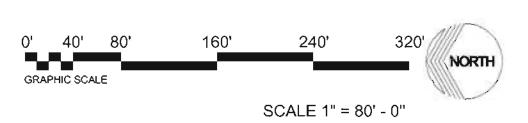
CONCEPTUAL **CIRCULATION PLAN**

SYMBOLS LEGEND

ACCESS ROUTES

EGRESS ROUTES

INTERNAL ROUTES



Dania Entertainment Center, LLC

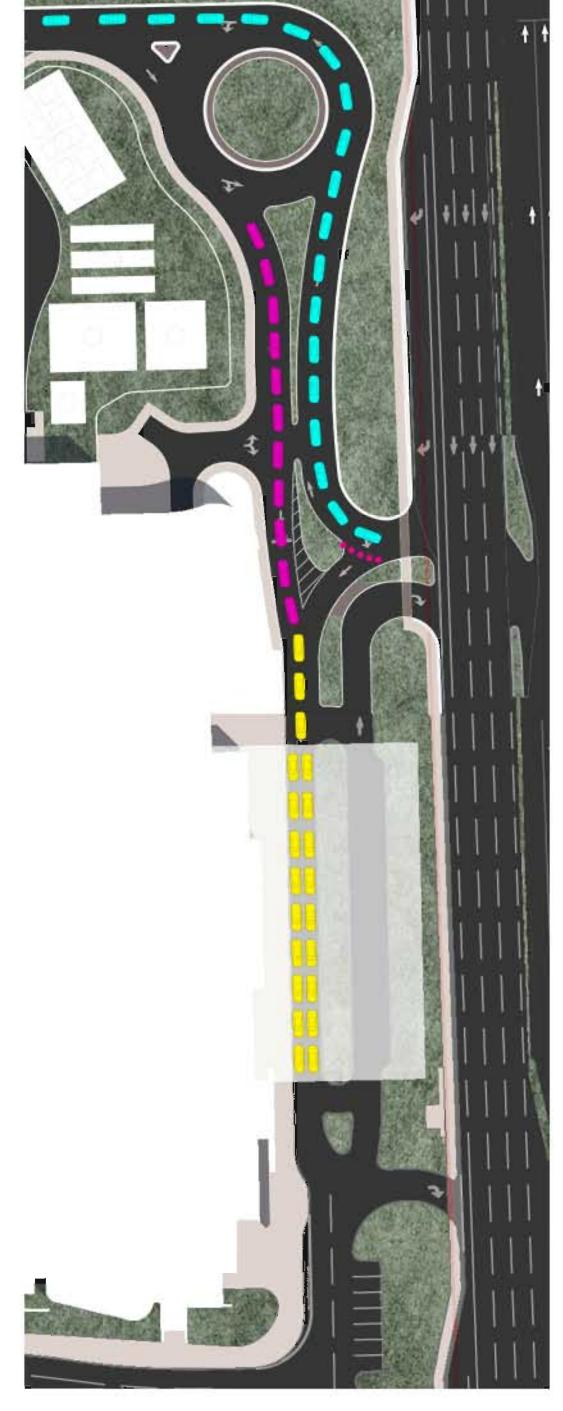
FROST PARK

NE 5TH AVE

NE 3RD AVE



CHURCH PARCEL



QUEUING STRATEGY DIAGRAM

REGULAR QUEUE HIGH-DEMAND QUEUE THROUGH ACCESS

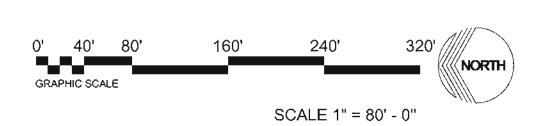
CONCEPTUAL **CIRCULATION PLAN**

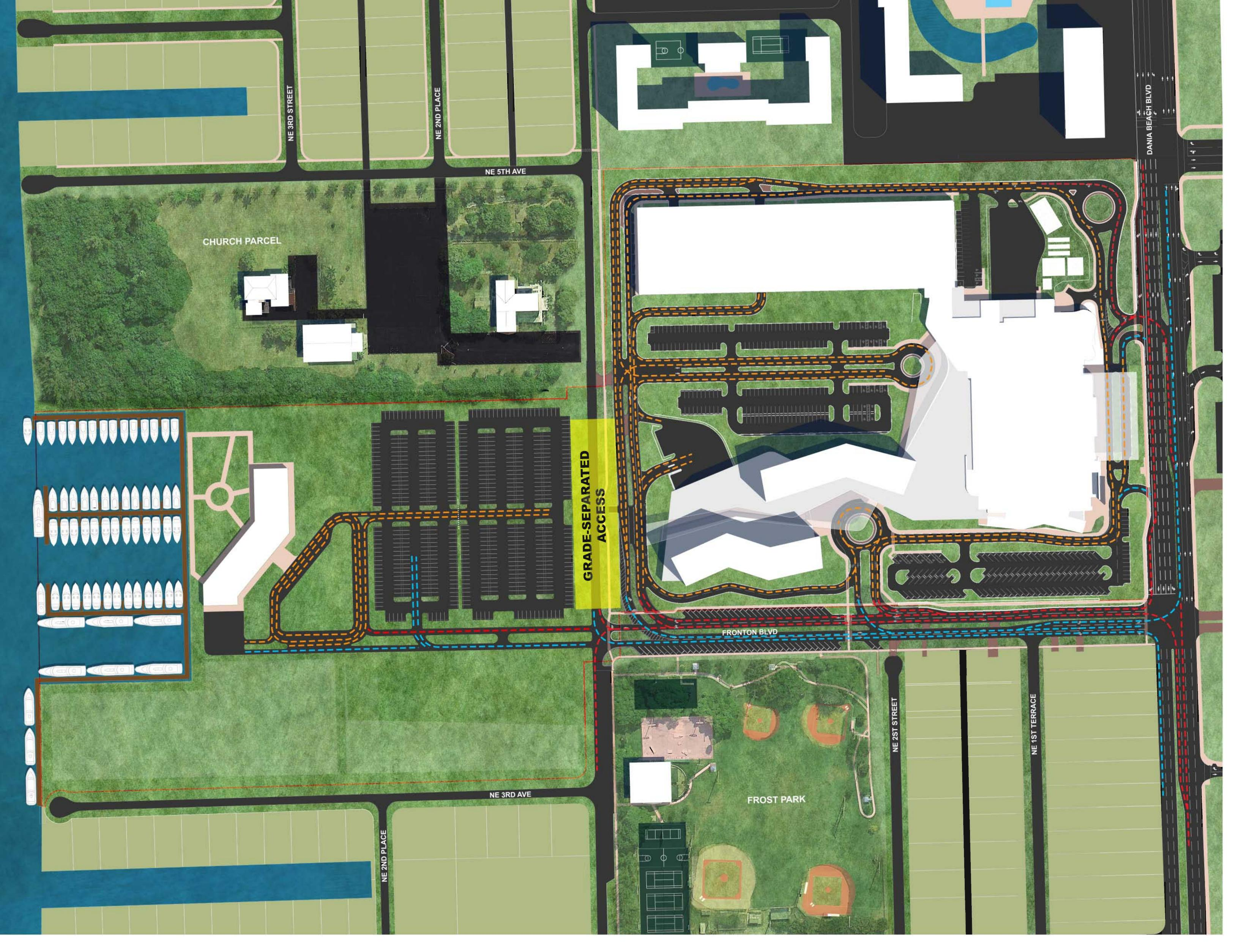
SYMBOLS LEGEND

ACCESS ROUTES

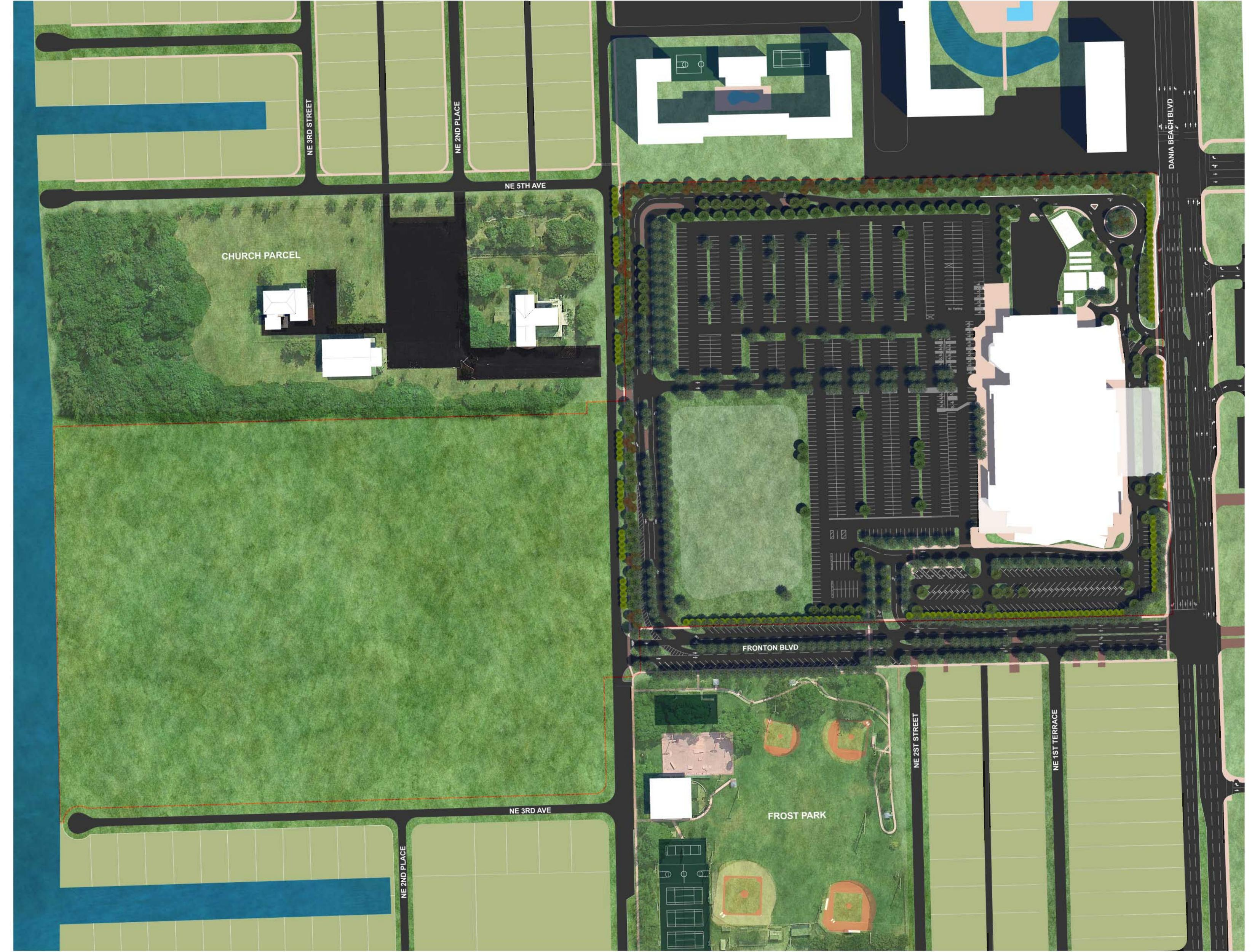
EGRESS ROUTES

INTERNAL ROUTES



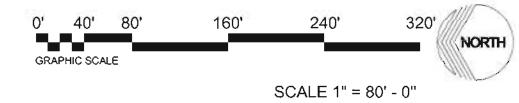


SEE DEVELOPER'S AGREEMENT FOR SPECIFICATIONS ON LANDSCAPING



CONCEPTUAL LANDSCAPE PLAN

- LARGE CANOPY TREE
- LARGE ACCENT TREE
- SMALL TREE
- PALM



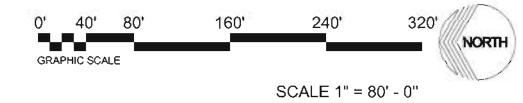


SEE DEVELOPER'S AGREEMENT FOR SPECIFICATIONS ON LANDSCAPING



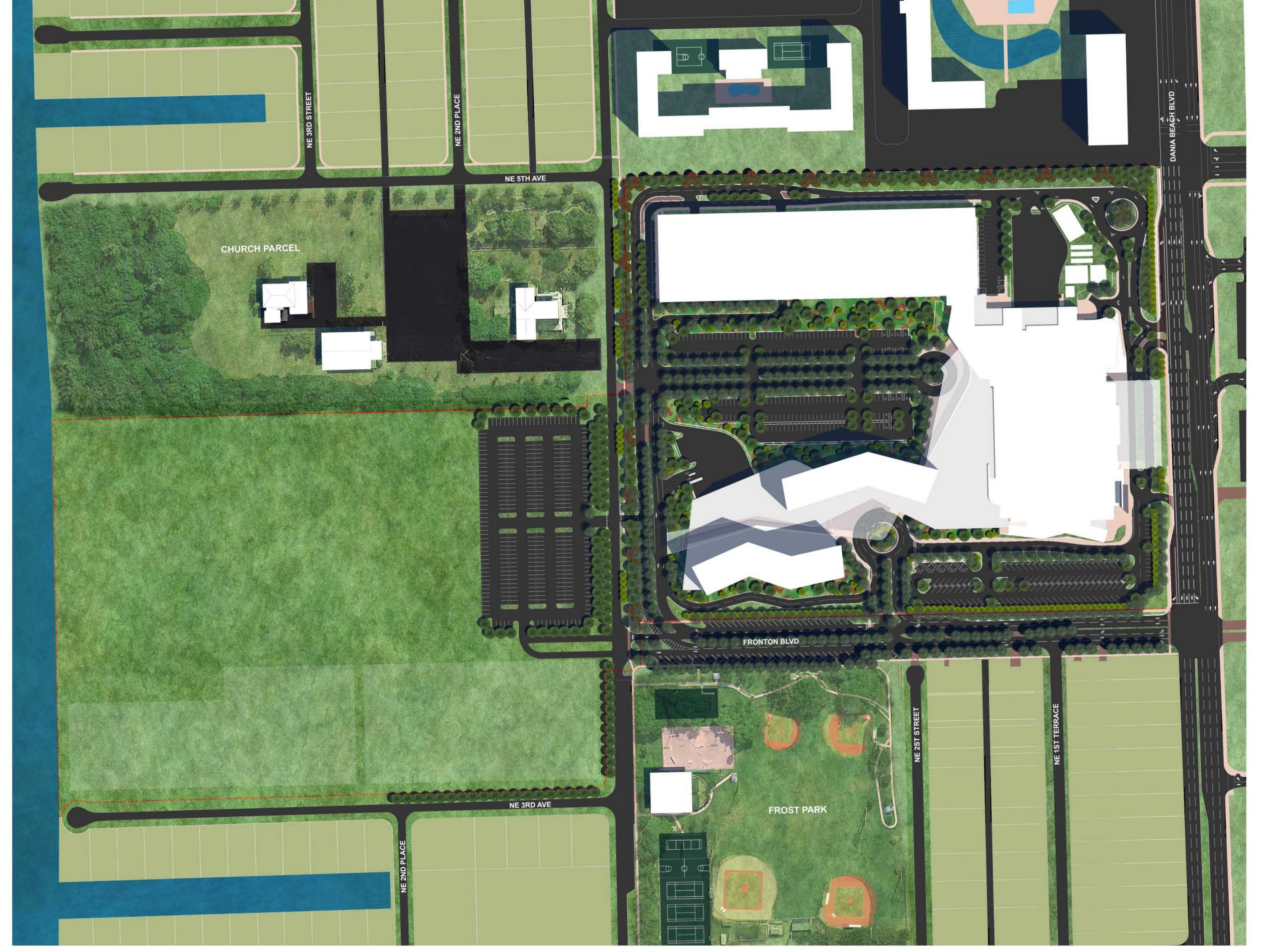
CONCEPTUAL LANDSCAPE PLAN

- LARGE CANOPY TREE
- LARGE ACCENT TREE
- SMALL TREE
- PALM






SEE DEVELOPER'S AGREEMENT FOR SPECIFICATIONS ON LANDSCAPING

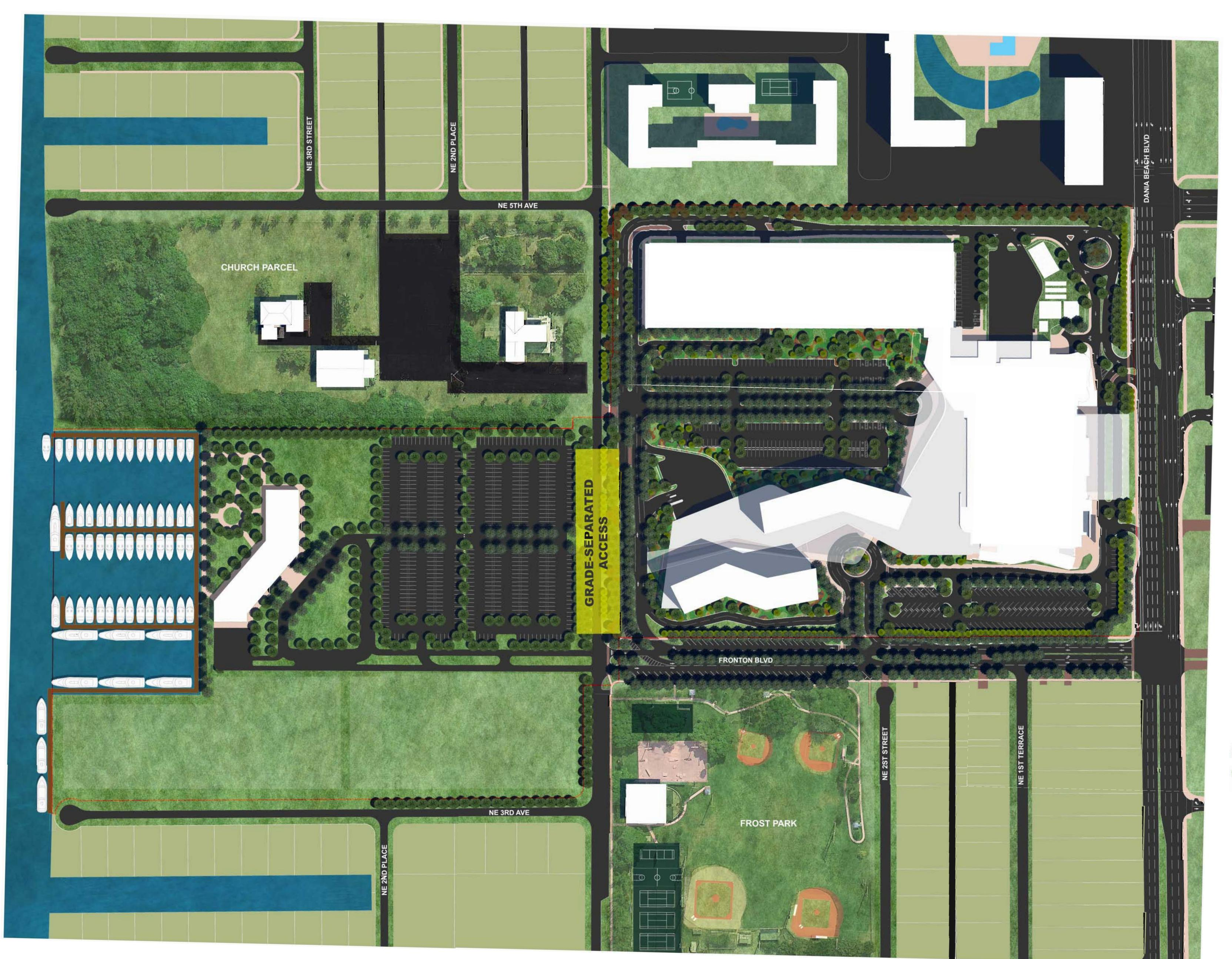


CONCEPTUAL LANDSCAPE PLAN

- LARGE CANOPY TREE
- LARGE ACCENT TREE
- SMALL TREE
- PALM







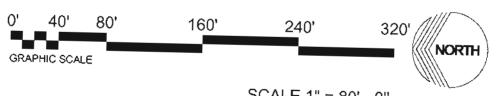
*NOTE: ALL DIMENSIONS ARE APPROXIMATE - TYP.

SEE DEVELOPER'S AGREEMENT FOR SPECIFICATIONS ON LANDSCAPING

CONCEPTUAL LANDSCAPE PLAN

- LARGE CANOPY TREE
- LARGE ACCENT TREE
- SMALL TREE
- * PALM





SEE DEVELOPER'S AGREMENT FOR SPECIFICATIONS ON LANDSCAPING

SMALL TREES 8-10 FEET TALL











SHADE TREES 10-14 FEET TALL

DESERT CASSIA





PINK TRUMPET TREE

CREPE MYRTLE



SIMPSON STOPPER



ACCENT TREES 10-14 FEET TALL



HEDGES (SHRUBS) 3 GAL.-7 GAL (2'-5' FEET TALL)




PALMS 10-18 FEET TALL




















Calvin, Giordano & Associates, Inc.

MEDJOOL PALM







WINTER - 12.00PM



WINTER - 4.00PM



AUTUMN - 9.00AM



AUTUMN - 12.00PM

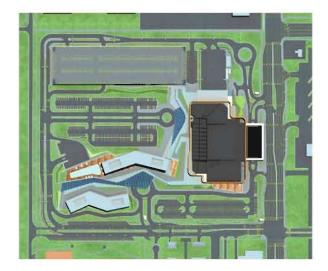


AUTUMN - 4.00PM





SUMMER - 9.00AM



SUMMER - 12.00PM



SUMMER - 4.00PM



SPRING - 9.00AM



SPRING - 12.00PM

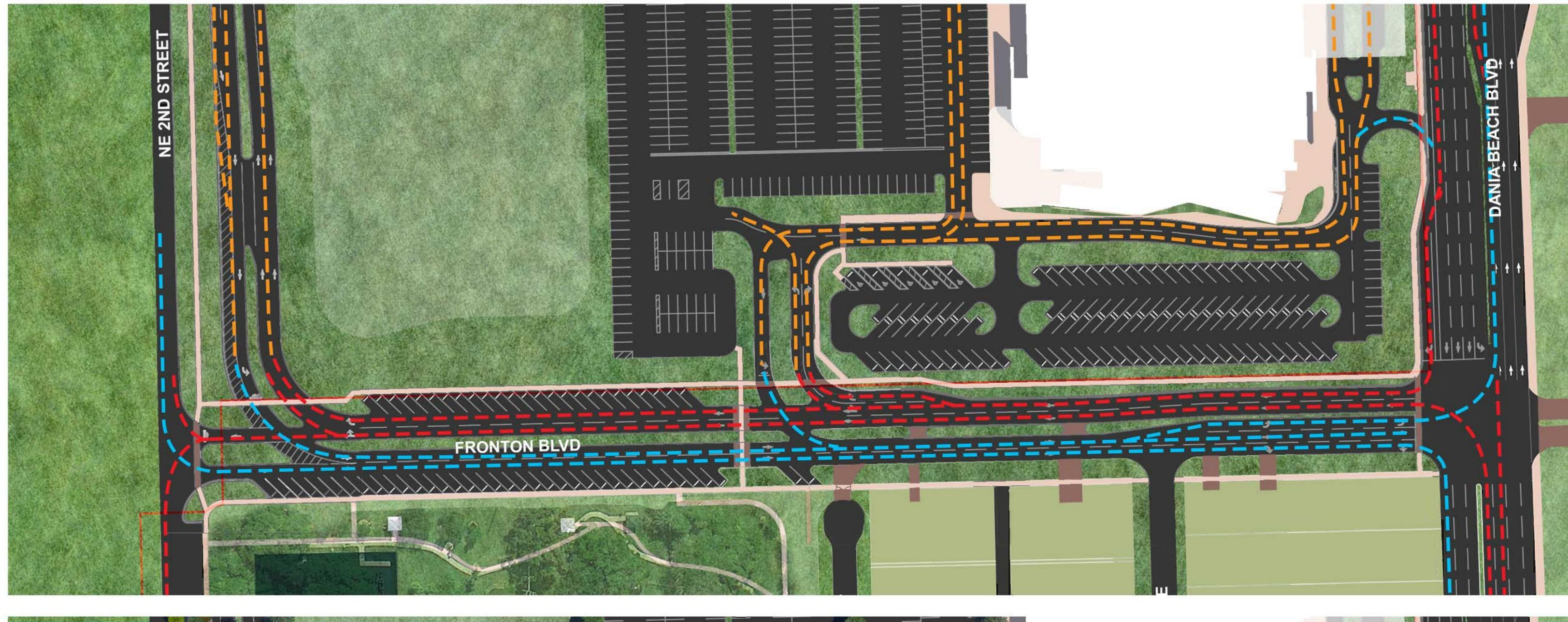


SPRING - 4.00PM



*NOTE: ALL DIMENSIONS ARE APPROXIMATE - TYP.

SEE DEVELOPER'S AGREEMENT FOR SPECIFICATIONS ON LANDSCAPING



CONCEPTUAL CIRCULATION PLAN

SYMBOLS LEGEND

ACCESS ROUTES

EGRE

EGRESS ROUTES

INTERNAL ROUTES



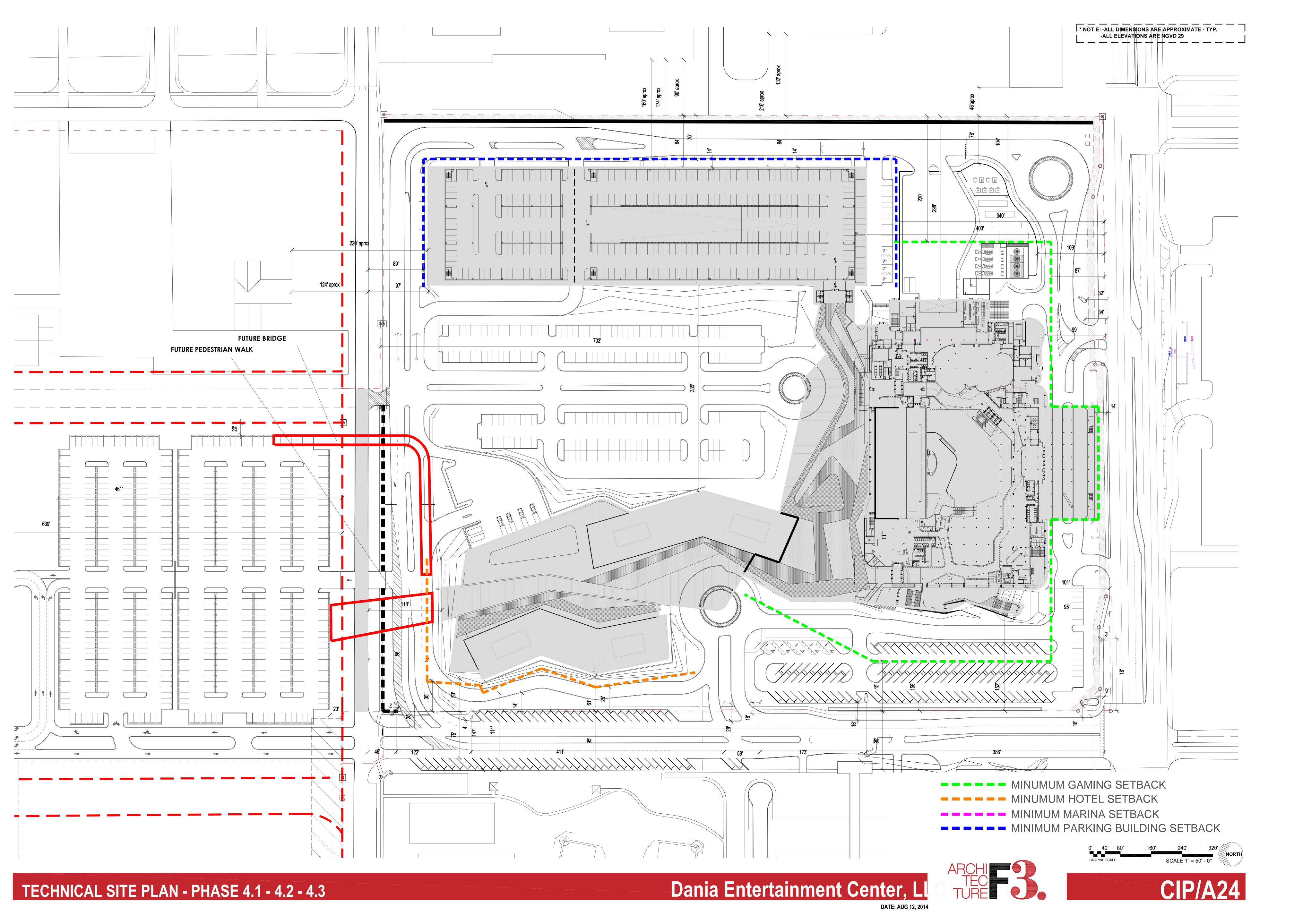
CONCEPTUAL LANDSCAPE PLAN

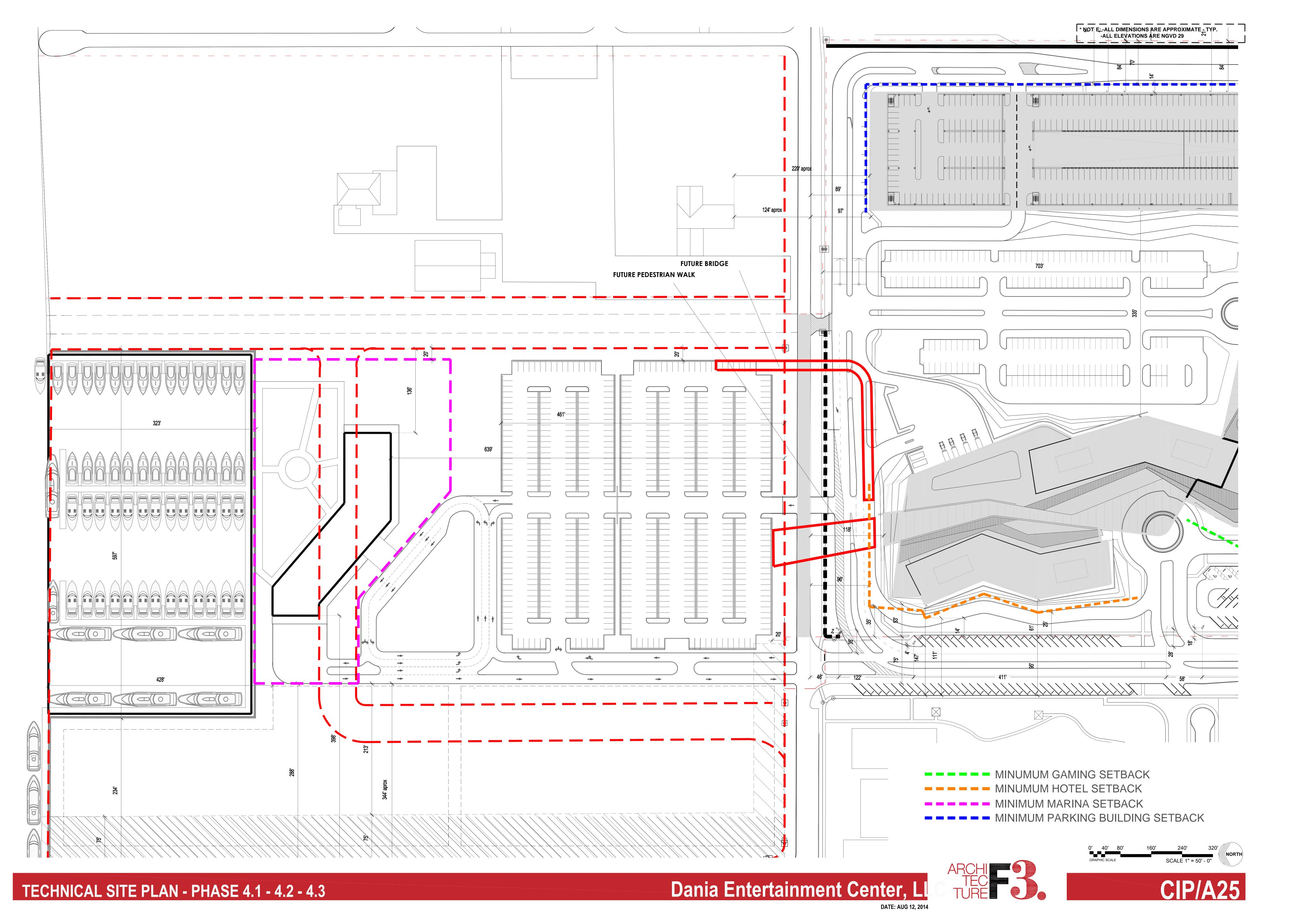
- LARGE CANOPY TREE
- LARGE ACCENT TREE
- SMALL TREE
- PALM

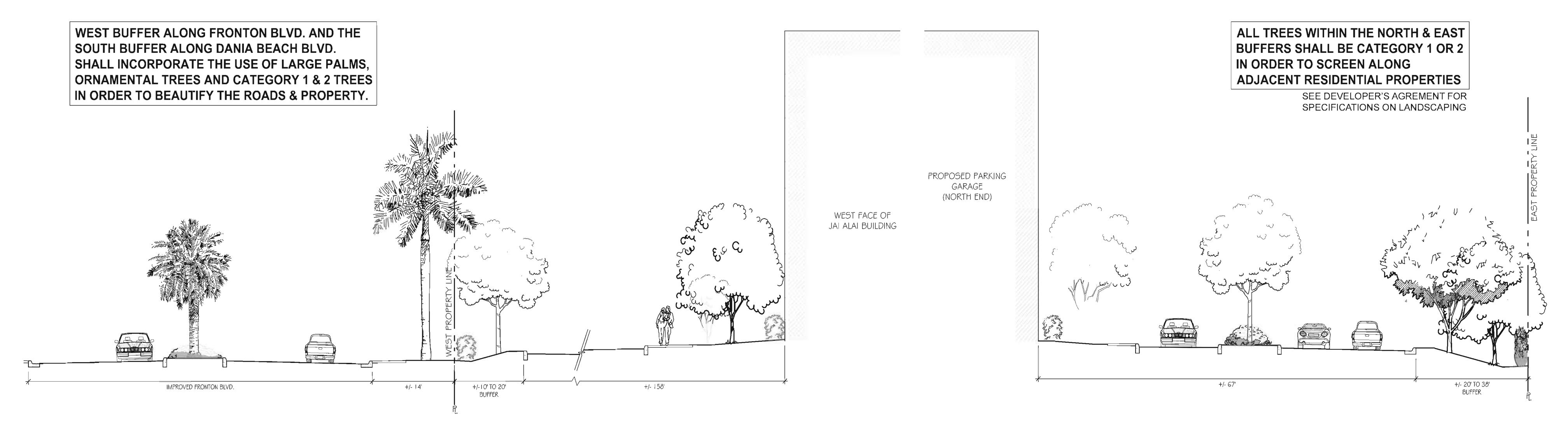












PROTOGOD FACING
CORACT
FESTIVATION OF THE PROTOGOD FACING
CORACT
FESTIVA

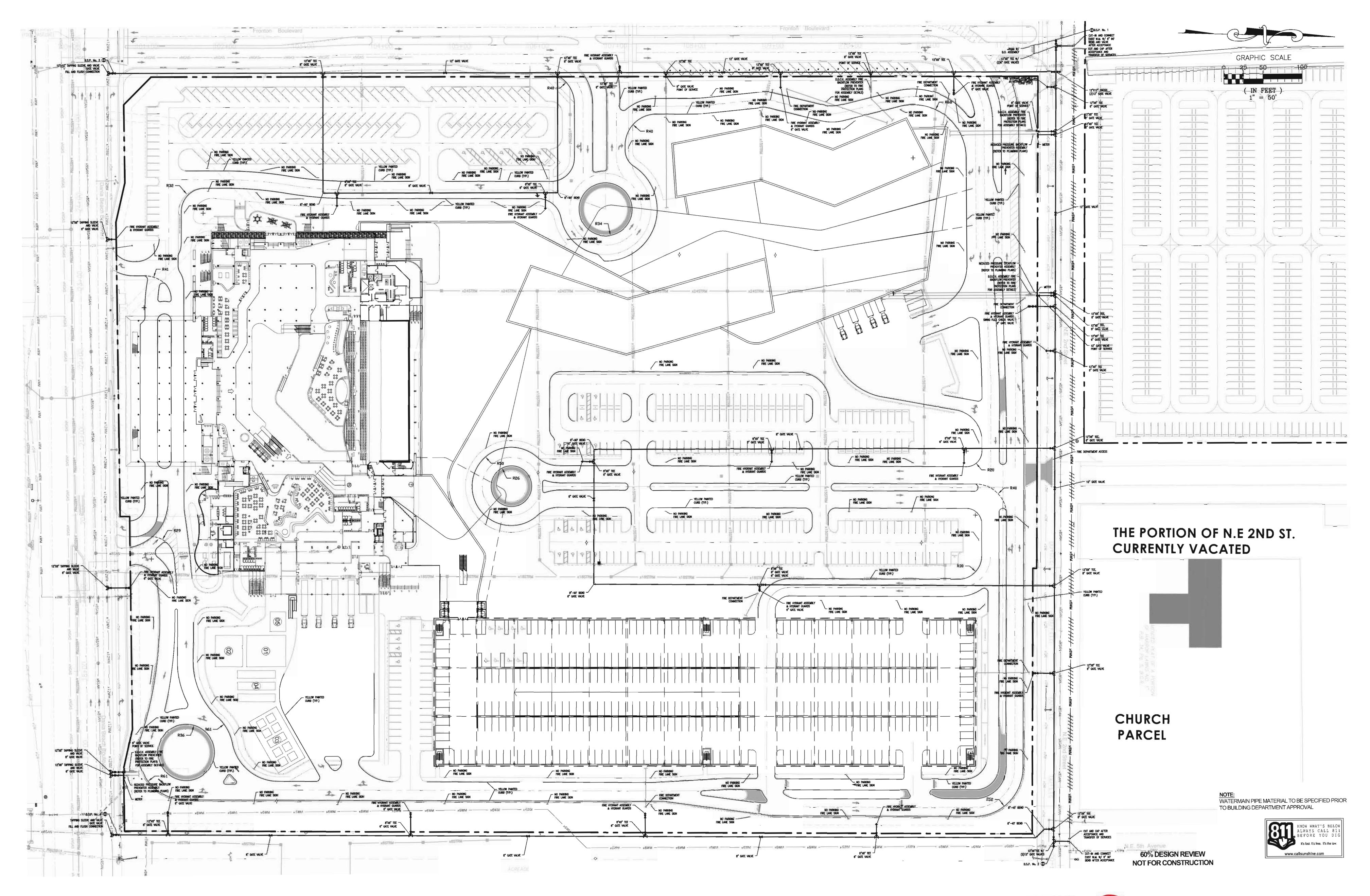
SECTION ALONG SOUTH BUFFER @ EXISTING JAI ALAI BUILDING

SECTION ALONG WEST BUFFER @ JAI ALAI BUILDING

SECTION ALONG NORTH BUFFER @ PARKING GARAGE

SECTION ALONG EAST BUFFER @ PARKING GARAGE







DATE: AUG 12, 2014